GeoNet ~ An Update



Sara Page GNS Science



Earthquakes

GeoNet	Latest News ៧	Connect i	Quakes	Volcano	Tsunami	More 🔻	EQC & GNS Science
Welcome to	GeoNet - the officia	l source of geolo	ogical hazard i	information fo	r New Zealand	ł.	
Home	Quakes Info 🗗	Drums	Regions -	New Zea	aland: All	Felt	Map & Stats Mobile

Volcanic Alert Level Summary

Table showing the latest volcanic alert levels. The most active volcanoes are

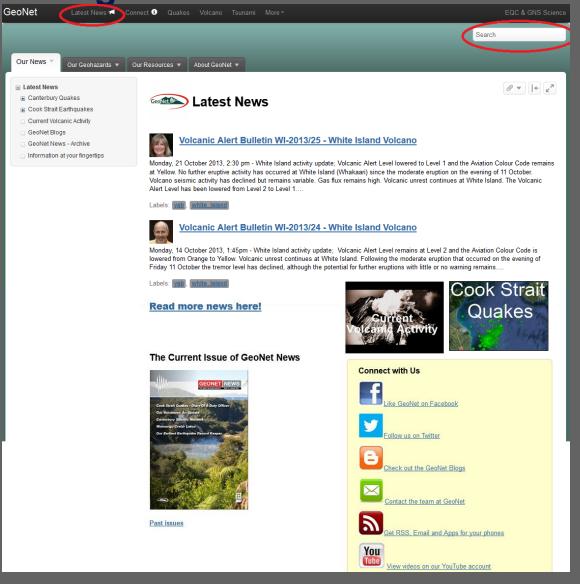
Felt Quakes

This is a list of recent earthquakes that may have been felt in the New Zealand region.

	Public Id: 2013p796937	2 hours ago	shown first. <u>Volcanic Alert Bulletins</u> (1) are issued whenever there is a significant change in volcanic activity in New Zealand.			
and the second	NZDT: Wednesday, October 23 2013 at 9:48:27 am Maximum intensity ?: weak Depth: 17 km		Volcano	Alert Level	Aviation Colour Code	
			White Island updated!	1	YELLOW	
	Magnitude: 2.2 Location: 5 km north of Tolaga Bay		Tongariro	1	GREEN	
	Felt it?		Ruapehu	1	GREEN	
			Ngauruhoe	0	GREEN	
	Public Id: 2013p796465	6 hours ago	Kermadec Islands	0	GREEN	
and the second second	NZDT: Wednesday, October 23 2013 at 5:36:59 am Maximum intensity ?: weak		Mayor Island	0	GREEN	
	Depth: 5 km		Rotorua	0	GREEN	
	Magnitude: 2.0 Location: 5 km south-west of Wairoa		Northland	0	GREEN	
	Felt it?		<u>Okataina</u>	0	GREEN	
			Auckland Volcanic Field	0	GREEN	
and the second s	Public Id: 2013p796196	9 hours ago	Taranaki/Egmont	0	GREEN	
	NZDT: Wednesday, October 23 2013 at 3:13:44 am Maximum intensity ?: weak Depth: 24 km Magnitude: 2.9 Location: 5 km south-east of Seddon Felt it?		<u>Taupo</u>	0	GREEN	

View more earthquakes

Info.geonet.org.nz



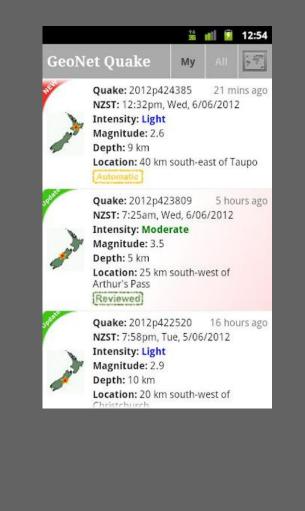


Smartphones



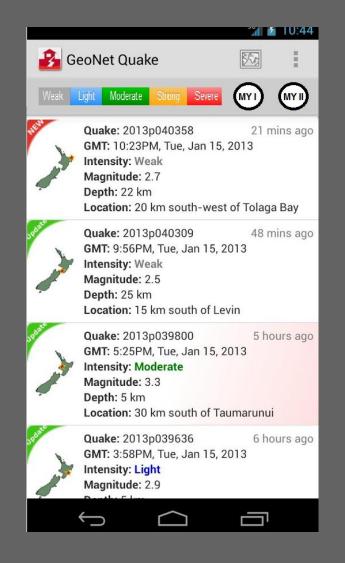
GeoNet Quake





Smartphone improvements

- Replace <u>all</u> quakesqwith intensity options like the website.
- Have one or two my filter/quakesq tabs.
- *[″]* Add to settings:
 - . Add ability to select multiple locations
 - . Add extra level of settings for advanced users with magnitude, depth and maybe AM/PM options
 - . Rename so it so obvious what the settings are for (eg. <u>My</u> quake settings <u>My</u> filter settings d



Smartphone improvements







Felt it?

GNS Science

Website improvements

Quake Search

This application allows you to search the earthquake catalogue using temporal, spatial, depth, magnitude and quality constraints, build queries to request data in different formats, or show search result on interactive map.

Enter search parameters in the text boxes or select default values from the dropdown lists, zoom/pan the map to change search boundary after selecting Map Extent.

Date (UTC)	Clear		THE LAN	
Date (010)		+	1 1 1 1 2 5	
Last Week	Nonth 💿 Last Year		19-2 H 5 1	
From 2013-9-10 🗰 08:00	То 2013-9-10 🗰 08:00			
Location	Clear			· · ·
Location	Cicar			
Map Extent				· · · · · · ·
Latitude/Longitude ¥		1 1 1 1 1 1 1 1 1 1 1 1 1 1 1 1 1 1 1	· · · · · · · · · · · · · · · · · · ·	•
			•	° • •
Region			a *: • • •	1 and
O Auckland and Northland	Nelson and West Coast	•		
Caterbury	Otago and Southland	1		
Fiordland	🔘 Taranaki	Aller of	•••••	12 4 10
Gisborne	Tongariro and Bay of Plenty		o **** 👌 👘 🖕	
Hawke's Bay	Wellington	° 2		
Depth, Magnitude & Qualit	y Clear			
Deptil, Magintude a quant	y Olean		Ball? e to	
Depth (km): Min	Max	A NOR		9 •
Magnitude: Min	Max		0	
		• • • •		
Output 💿 Build Query 💿	Show on Map		C. Later	And in the local division of the local divis
		Total Number of Quakes: 116	52	
Output Format GeoJSON	J			







www.geonet.org.nz



Kōmihana Rūwhenua

