



Delivering the New Zealand Geospatial Strategy -Issues and Opportunities in Support of Lifeline Utilities

2008 National Lifelines Forum : 7-8 October, Wellington

Geoff O'Malley, Senior Analyst, New Zealand Geospatial Office



- Trends in geospatial information
- What is the NZ Geospatial Strategy?
- Geospatial issues and opportunities for lifeline networks



Nokia and the N95

"Your device, the internet and the world become one with the Nokia N95's integrated GPS and maps"

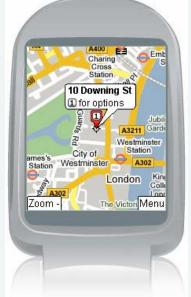
See: www.nokia.co.uk/A4275003





Maps you on your mobile phone.

• Interactive maps & search - orient yourself visually.



• Satellite imagery — get a bird's eye view of your desired location.

New ways of using data

New Zealand Geospatial Office





Utilize a 3D <u>GPS</u> System Through Toshiba's <u>New Phone</u>

http://www.dlmag.com/1074/utulize-a-3d-gps-system-through.html

Stolen from Michael Jackson, University of Nottingham

Commercial Investment



Google:	Where2, Keyhole 2004	
Microsoft:	Geotango 2005; Vexcel 2006	
Leica Geosystems:	ER Mapper, Ionic, Navtel 2006/7	
Pitney Bowes:	MapInfo {GDC} 2007	
TomTom:	TeleAtlas 2007	
Nokia:	Navteq <\$8.3b> 2007	


Demand & visibility



Google maps,google earth		
Tip: You can compare s	earches by separating with commas.	
Trend history		
google maps ●google earth		
Search volume		l <u>pdates Google Earth, Google Maps, Google Maps API</u> Dnline - J un 13 200 6
,M		<u>s are My Maps says Google Maps</u> Apr 5 2007
		arth focuses on Darfur atrocities ten - Apr 11 2007
2004 2005		<u>dds Google Sky feature to Google Earth</u> ack - Aug 22 2007
		<u>i bans Google Earth teams from military bases</u> om - Mar 7 2008
		up with Google Earth to help refugees its Times - Apr 8 2008
All regions 💽 All years 💌	-	vs results »
Regions	Cities	Languages
1. <u>Canada</u>	1. Toronto, Canada 🛛 🗧	1. English
2. <u>Spain</u>	2. Montreal, Canada 🗧	2. Italian
3. United Kingdom	- 3. London, United Kingdom =	3. Dutch
4. Portugal	4. Madrid, Spain	4. German
5. Australia ———	5. Manchester, United Kingdom	5. Portuguese
6. United States	6. Brentford, United Kingdom =	6. Spanish
7. Italy	7. San Francisco, CA, USA =	7. Polish
8. Netherlands	- 8. Sydney, Australia =	8. French —

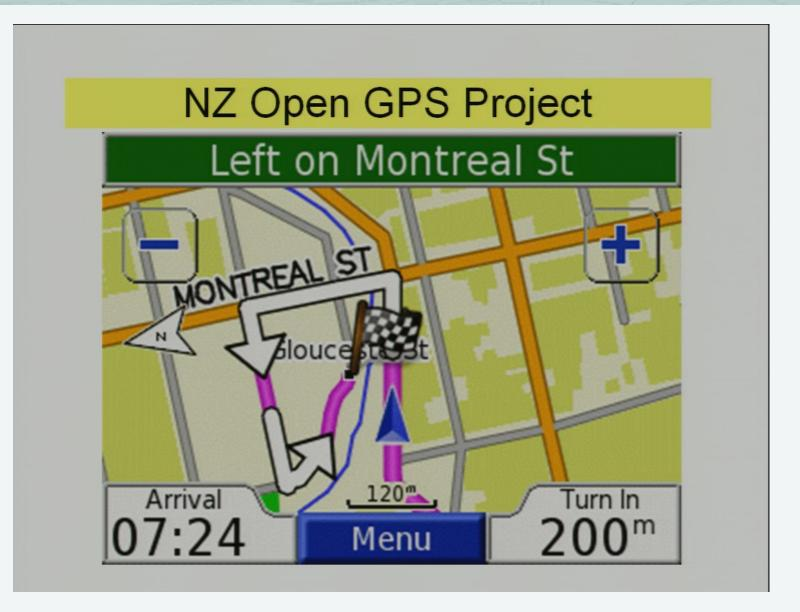
Supply – new sources





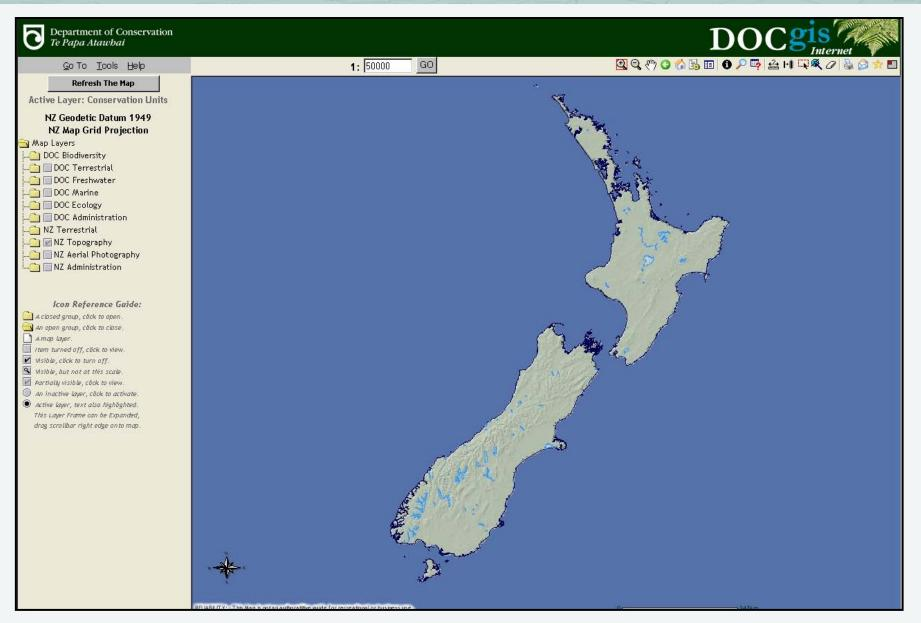




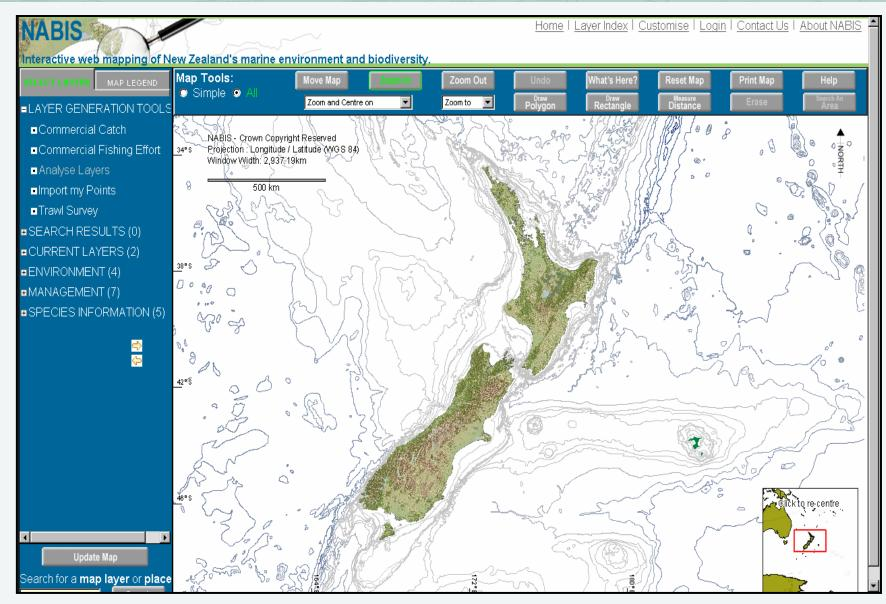


Wide usage



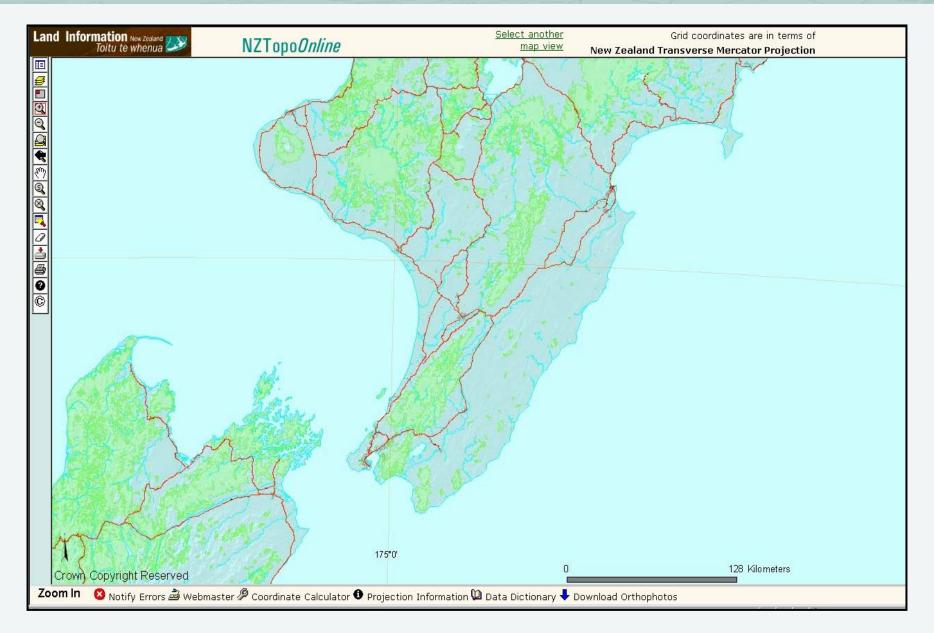










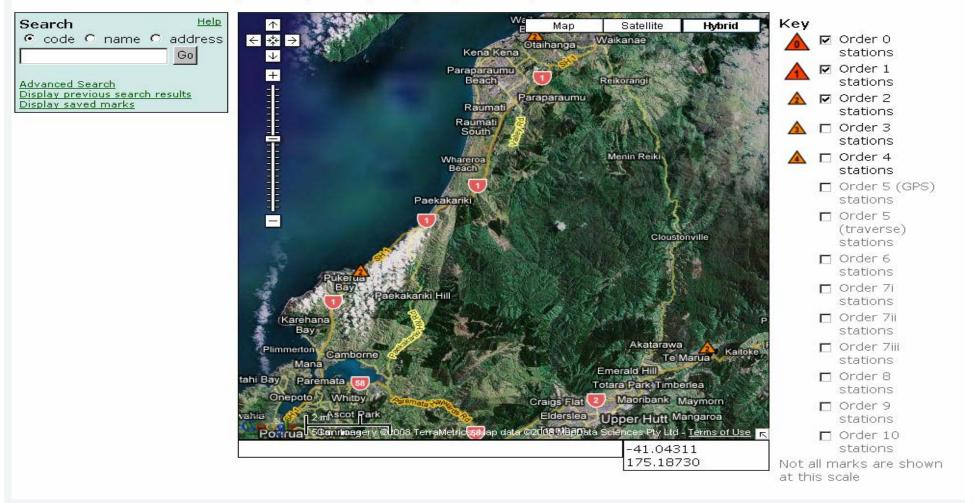




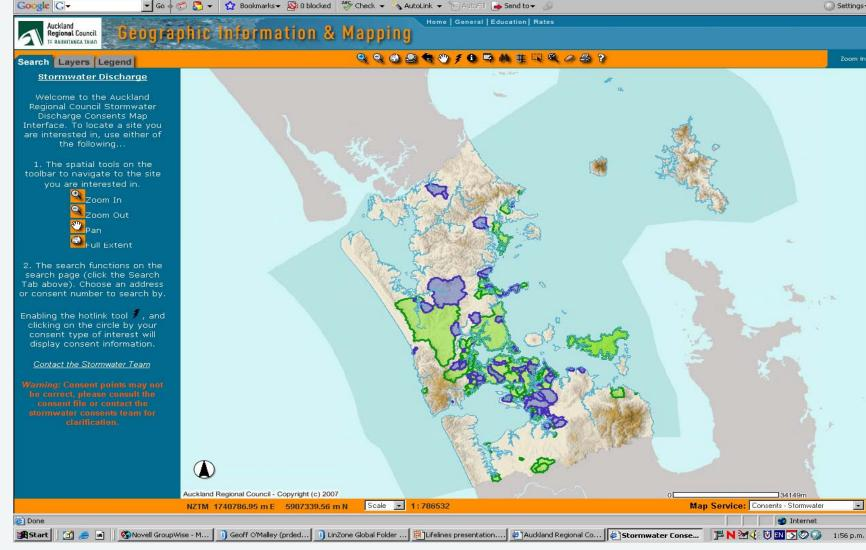
LINZ Geodetic database

The Geodetic Database can be used to search for and download information about 105292 geodetic marks in New Zealand, the Chatham Isl

The database can be accessed by searching on a map or by using a text only version.



New Zealand Geospatial Office 🚰 Stormwater Consents - Auckland Regional Council - maps.arc.govt.nz - Mi<u>crosoft Internet Explorer</u> - 8 × File Edit View Favorites Tools Help 🕁 Back 🔹 🤿 🖉 😰 🚰 🔞 Search 🕋 Favorites 🖓 Media 🍏 🛃 🖬 🚽 🚍 😴 👯 💽 → → Go Links → Address 🙆 http://maps.arc.govt.nz/website/maps/map_stormwater.htm 🔽 Go 🍬 🧭 🌄 👻 🚼 Bookmarks 🗸 💁 O blocked 🛛 🤔 Check 👻 🔨 AutoLink 👻 🐚 AutoFill 🍑 Send to 🗸 🍐 O Settings -Geographic Information & Mapping Q Q 🕲 🚇 🗬 👋 🗲 🕮 🛤 🏛 🖽 🖗 🖉 🎒 ? om Out





The Open Geospatial Consortium (OGC)

- Voluntary consensus standards organization
- Formed in 1994
- Leading the development of standards for geospatial and location based services.
- Twenty three adopted standards
- Four are International Standards Organisation (ISO) standards

Geospatial sector growing



- Approximately 70 to 80 percent of the information managed by business is somehow connected to a specific location—an address, street, intersection, or "xy" coordinate
- geospatial technology is finding its way into every corner of the business world
- the technology's uses are so widespread and diverse, the geospatial market is growing at an annual rate of almost 35 percent

Source: Geospatial Information & Technology Association – Australia and New Zealand




Trends in geospatial information

- What is the NZ Geospatial Strategy?
- Geospatial issues and opportunities for lifeline networks

NZ Geospatial Strategy







Trusted geospatial information that is available, accessible, able to be shared and used to support the:

- safety and security of New Zealand
- growth of an inclusive, innovative economy
- preservation and enhancement of our society, culture and environment



New Zealand Geospatial Office



Governance

Data

Access

Interoperability

Strategy – governance structure



Geospatial Strategy Governance Structure

Joint Ministerial Group Minister for Land Information and Minister for Information Technology

Geospatial Executives Group (GEG)

Made up of senior representatives of key public agencies (representatives from local and central government and Crown entities).

Key accountability: Implementation of the strategy

Representatives from industry, universities & Crown Research Institutes



Made up of technical and policy geospatial experts from key agencies.

Geospatial Advisory Committee (GAC)

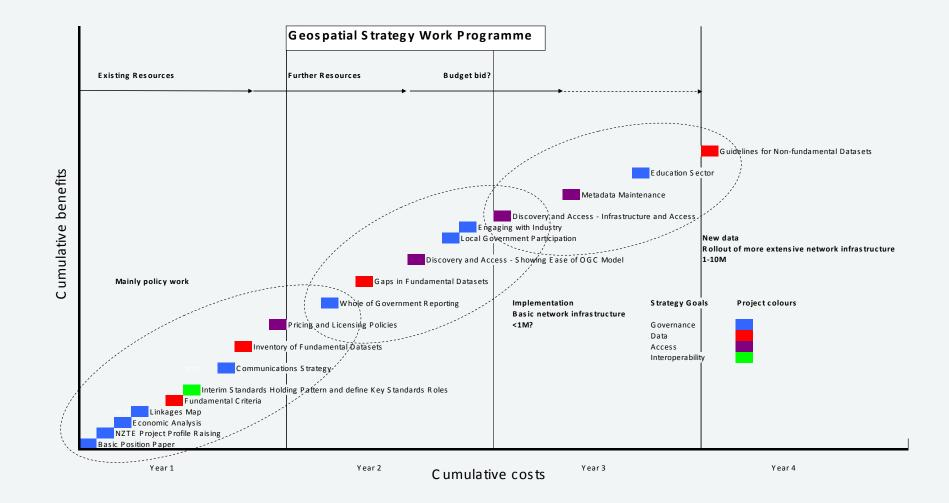
Key accountability: Advising the GEG and facilitating the interagency implementation of the decisions of the GEG and Ministers

Geospatial Office

The Office forms the coordinating point and engine room for the development of the work programme


Strategy – work programme













New Zealand Geospatial Office



he technology, policies, standards, human resources, and related activities necessary to acquire, process, distribute, use, maintain, and preserve spatial data."

obal Spatial Data Infrastructure Association broach to work, SDI for Access & Interoperability



- Distributed spatial data infrastructure
- Provide adequate metadata
- Publicly funded data free to all ?
- Open standards
- Web services
- Platform neutral (open source fine)
- Maintain once, access at source, permissions set at source



- Trends in geospatial information
- What is the NZ Geospatial Strategy?
- Geospatial issues and opportunities for lifeline networks



- Sharing information heading of Ch 4 Working in Transport Corridors draft code of practice
- NZ Utilities Advisory Group (NZUAG)
- NZ Geospatial Office submission on draft code – if wanting to share information, use open geospatial standards (basis for sharing of information)

ZUAG & utility infrastructure

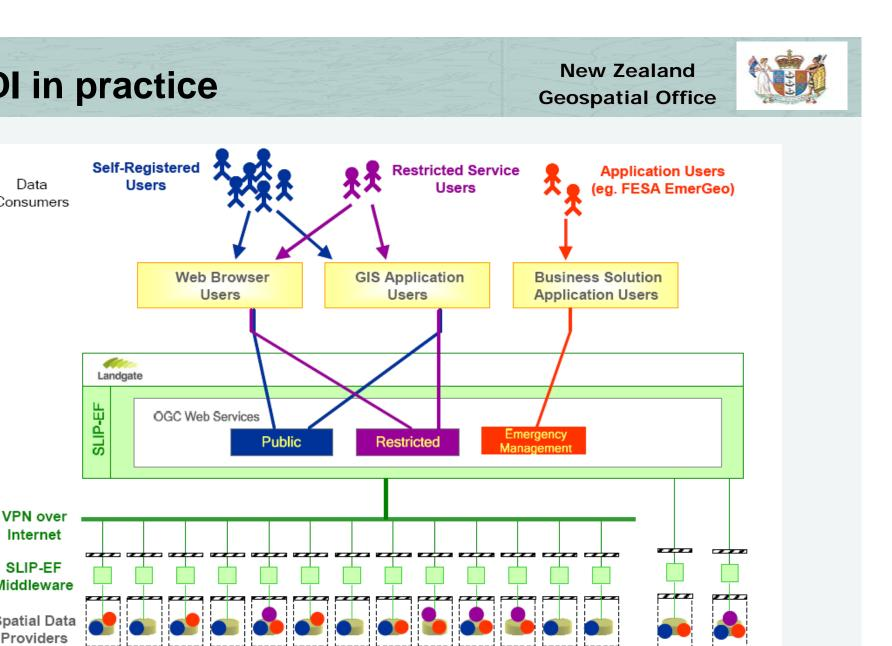
New Zealand Geospatial Office



Third party damage to the utility infrastructure, due to ack of knowledge of the location of different utility companies cables and pipes, is widespread and very costly to the nation

Civil Defence also needs to know the location of nfrastructure information so they can efficiently respond to natural disasters and other dangerous incidents

NZUAG supports the integration of local authority and utility asset information held within their respective Geospatial Information Systems






New Zealand Geospatial Office



Vision? A Hawkes Bay Geospatial Portal

- Will Provide...
 - Geospatial Maps
 - Geospatial Data
- Vendor Independent
 - 3x MapInfo (Napier, Wairoa and Central HB)
 - 1x ESRI (HBRC)
 - 1x Genamap (Hastings)
- Maps using MapServer + WMS Feeds ?
- Searchable
- Distributed






wkes Bay regional SDI concept


New Zealand Geospatial Office



Metadata Solution? GeoNetwork Open Source



- Searchable
- Distributed
- Standards Compliant
 - ISO 19139/19115
 - ANZLIC Profile via BlueNet Project
- Harvest Metadata from...
 - Other GeoNetwork Nodes
 - Z3950 Remote Search
 - Catalogue Services for the Web v2 0



spatial Metadata



- metadata record is a file of information which captures the basic characteristics of a data or information resource (usually presented as an XML document)
- it represents the who, what, when, where, why and how of the resource
- contains information such as accuracy, lineage, quality information (capture standards), access constraints, currency, contact details
- critical for discovery & access of geospatial



- ed by Environment Waikato
- bilot to demonstrate integration of land related data for the benefit of Regional Councils and Territorial Authorities
- enable integrated planning and monitoring to improve sustainable decision-making
- save costs and reduce risks through sharing such data and reducing replication of collection and storage
- critical datasets: terrain model, cadastre, imagery (aerial, satellite), fluvial network, physical road centreline

her possible sources of geospatial data r Lifeline Groups

New Zealand Geospatial Office




LUCAS satellite imagery, 10m resolution – Feb 2009 ortho-rectified

KiwImage satellite imagery, 2.5m & 0.6m resolution – next 2-3 years NZ coverage

New topographic map series – Sept 2009 LiDAR inventory











Topo50 map series

New Zealand Geospatial Office



tire national 1:50,000 map ries (452 maps) will be launched September 2009

hergency services will switch air 111 systems to NZTM2000 d use Topo50 maps from ptember 2009







- www.geospatial.govt.nz
- www.nzuag.org.nz
- www.gita.org
- www.linz.govt.nz
- www.gis.org.nz



use open geospatial standards for access and interoperability (OGC, ISO, ANZLIC metadata)



Thank you